

ORDINANCE NO. 027, 2018
OF THE COUNCIL OF THE CITY OF FORT COLLINS
ANNEXING THE PROPERTY KNOWN AS THE WATER TREATMENT FACILITY
ANNEXATION NO. 3 TO THE CITY OF FORT COLLINS, COLORADO

WHEREAS, Resolution 2017-109, finding substantial compliance and initiating annexation proceedings for the Water Treatment Facility Annexation No. 3, as defined therein and described below, was previously adopted by the City Council; and

WHEREAS, Resolution 2018-011 setting forth findings of fact and determinations regarding the Water Treatment Facility Annexation No. 3 was adopted concurrently with the first reading of this Ordinance; and

WHEREAS, the City Council has determined that it is in the best interests of the City to annex the property to be known as the Water Treatment Facility Annexation No. 3 (the "Property") to the City.

NOW, THEREFORE, BE IT ORDAINED BY THE COUNCIL OF THE CITY OF FORT COLLINS as follows:

Section 1. That the City Council hereby makes and adopts the determinations and findings contained in the recitals set forth above.

Section 2. That the City Council hereby incorporates the findings of Resolution 2017-109 and Resolution 2018-011 and further finds that it is in the best interests of the City to annex the Property to the City.

Section 3. That the Property, more particularly described as:

A TRACT OF LAND LOCATED IN THE WEST HALF OF SECTION 9, TOWNSHIP 7 NORTH, RANGE 69 WEST OF THE SIXTH P.M.; COUNTY OF LARIMER, STATE OF COLORADO; BEING MORE PARTICULARLY DESCRIBED AS FOLLOWS:

COMMENCING AT THE CENTER QUARTER CORNER OF SAID SECTION 9, AND CONSIDERING THE SOUTH LINE OF THE NORTHWEST QUARTER OF SAID SECTION 9 TO BEAR N88°54'50"W, SAID LINE BEING MONUMENTED ON ITS EAST END BY A 3" ALUMINUM CAP STAMPED LS 20123, AND ON ITS WEST END BY A 3-1/4" ALUMINUM CAP STAMPED LS 34990, BASED UPON GPS OBSERVATIONS AND THE CITY OF FORT COLLINS COORDINATE SYSTEM, WITH ALL BEARINGS CONTAINED HEREIN RELATIVE THERETO;

THENCE ALONG THE SOUTH LINE OF SAID NORTHWEST QUARTER, N88°54'50"W, A DISTANCE OF 198.01 FEET TO A POINT ON THE WEST BOUNDARY OF THE MOUNTAIN VIEW SCHOOL ANNEXATION TO THE CITY OF FORT COLLINS;

THENCE ALONG SAID WEST BOUNDARY, S00°33'03"W, A DISTANCE OF 30.00 FEET TO A POINT ON THE SOUTH RIGHT-OF-WAY LINE OF LAPORTE AVENUE, SAID POINT BEING THE **POINT OF BEGINNING**;

THENCE N88°12'10"W, A DISTANCE OF 2,416.49 FEET TO THE WEST QUARTER CORNER OF SAID SECTION 9;

THENCE S89°37'32"E, A DISTANCE OF 2,415.93 FEET TO THE POINT OF INTERSECTION OF THE NORTH RIGHT-OF-WAY LINE OF LAPORTE AVENUE AND THE WESTERLY BOUNDARY OF WATER TREATMENT FACILITY ANNEXATION NO. 2;

THENCE ALONG SAID WESTERLY BOUNDARY, S88°37'40"W, A DISTANCE OF 699.44 FEET;

THENCE CONTINUING ALONG SAID WESTERLY BOUNDARY, S86°27'28"E, A DISTANCE OF 700.00 FEET TO THE POINT OF BEGINNING.

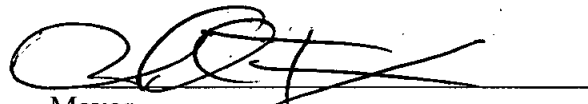
CONTAINING 51,508 SQUARE FEET (1.182 ACRES), MORE OR LESS

is hereby annexed to the City of Fort Collins and made a part of said City, to be known as the Water Treatment Facility Annexation No. 3, which annexation shall become effective upon completion of the conditions contained in Section 31-12-113, C.R.S., including, without limitation, all required filings for recording with the Larimer County Clerk and Recorder.


Section 4. That, in annexing the Property to the City, the City does not assume any obligation respecting the construction of water mains, sewer lines, gas mains, electric service lines, streets or any other services or utilities in connection with the Property hereby annexed except as may be provided by ordinances of the City.

Section 5. That the City hereby consents, pursuant to Section 37-45-136(3.6), C.R.S., to the inclusion of the Property into the Municipal Subdistrict, Northern Colorado Water Conservancy District.

Introduced, considered favorably on first reading, and ordered published this 6th day of February, A.D. 2018, and to be presented for final passage on the 20th day of February, A.D. 2018.


Mayor

ATTEST:

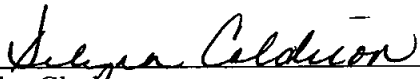

City Clerk



Passed and adopted on final reading on the 20th day of February, A.D. 2018.


Mayor

ATTEST:


City Clerk

