

ORDINANCE NO. 121, 2017
OF THE COUNCIL OF THE CITY OF FORT COLLINS
ANNEXING THE PROPERTY KNOWN AS THE NEWTON FIRST
ANNEXATION TO THE CITY OF FORT COLLINS, COLORADO

WHEREAS, Resolution 2017-066, finding substantial compliance and initiating annexation proceedings for the Newton First Annexation, as defined therein and described below, was previously adopted by the City Council; and

WHEREAS, Resolution 2017-081 setting forth findings of fact and determinations regarding the Newton First Annexation is being adopted concurrently with the first reading of this Ordinance; and

WHEREAS, the City Council has determined that it is in the best interests of the City to annex the property to be known as the Newton First Annexation (the "Property") to the City.

NOW, THEREFORE, BE IT ORDAINED BY THE COUNCIL OF THE CITY OF FORT COLLINS as follows:

Section 1. That the City Council hereby makes and adopts the determinations and findings contained in the recitals set forth above.

Section 2. That the City Council hereby incorporates the findings of Resolution 2017-066 and Resolution 2017-081 and further finds that it is in the best interests of the City to annex the Property to the City.

Section 3. That the Property more particularly described as:

A PORTION OF THE SOUTHWEST QUARTER OF THE SOUTHEAST QUARTER OF SECTION 3, TOWNSHIP 7 NORTH, RANGE 69 WEST OF THE 6TH PRINCIPAL MERIDIAN, COUNTY OF LARIMER, STATE OF COLORADO, BEING DESCRIBED AS FOLLOWS :

BASIS OF BEARINGS: THE SOUTH LINE OF THE SOUTHEAST QUARTER OF SECTION 3, TOWNSHIP 7 NORTH, RANGE 69 WEST OF THE 6TH PRINCIPAL MERIDIAN, ASSUMED TO BEAR S89°02'48"E.

COMMENCING AT THE SOUTH ONE-QUARTER CORNER OF SECTION 3, TOWNSHIP 7 NORTH, RANGE 69 WEST OF THE 6TH P.M.,

THENCE ON THE SOUTH LINE OF THE SOUTHEAST QUARTER OF SAID SECTION 3, S89°02'48"E A DISTANCE OF 264.53 FEET;

THENCE DEPARTING SAID SECTION LINE, N00°57'12"E A DISTANCE OF 30.00 FEET, TO A POINT ON THE NORTHERLY RIGHT-OF-WAY LINE OF VINE DRIVE AND THE NORTHERLY LINE OF THE LINCOLN JUNIOR HIGH SCHOOL SECOND ANNEXATION, SAID POINT BEING THE POINT OF BEGINNING;

THENCE N12°29'25"E A DISTANCE OF 125.00 FEET;

THENCE S10°35'02"E A DISTANCE OF 125.00 FEET, TO A POINT ON SAID NORTHERLY LINE;

THENCE ON SAID NORTHERLY LINE, N89°02'48"W A DISTANCE OF 50.00 FEET, TO THE POINT OF BEGINNING.

CONTAINING A CALCULATED AREA OF 3,062 SQUARE FEET OR 0.0703 ACRE.


is hereby annexed to the City of Fort Collins and made a part of said City, to be known as the Newton First Annexation, which annexation shall become effective upon completion of the conditions contained in Section 31-12-113, C.R.S., including, without limitation, all required filings for recording with the Larimer County Clerk and Recorder.

Section 4. That, in annexing the Property to the City, the City does not assume any obligation respecting the construction of water mains, sewer lines, gas mains, electric service lines, streets or any other services or utilities in connection with the Property hereby annexed except as may be provided by ordinances of the City.


Section 5. That the City hereby consents, pursuant to Section 37-45-136(3.6), C.R.S., to the inclusion of the Property into the Municipal Subdistrict, Northern Colorado Water Conservancy District.

Introduced, considered favorably on first reading, and ordered published this 5th day of September, A.D. 2017, and to be presented for final passage on the 19th day of September, A.D. 2017.

ATTEST:



Chief Deputy City Clerk





Mayor

Passed and adopted on final reading on the 19th day of September, A.D. 2017.

ATTEST:


Interim City Clerk




Mayor