

ORDINANCE NO. 034, 2017
OF THE COUNCIL OF THE CITY OF FORT COLLINS
EXPANDING THE BOUNDARIES OF THE FORT COLLINS
DOWNTOWN DEVELOPMENT AUTHORITY AND AMENDING
THE PLAN OF DEVELOPMENT OF THE AUTHORITY

WHEREAS, on April 21, 1981, City Council adopted Ordinance No. 046, 1981, creating the Fort Collins, Colorado Downtown Development Authority (the "Authority") and establishing the boundaries of the Authority; and

WHEREAS, on September 8, 1981, by Resolution 1981-129, the City Council approved the Authority's plan of development (the "Plan of Development"), which also describes the boundaries of the Authority; and

WHEREAS, pursuant to Section 31-25-822, Colorado Revised Statutes ("C.R.S."), subsequent to the organization of a downtown development authority, additional property may be included in the district of the authority, pursuant to a petition signed by the owner or owners in fee of each parcel of land sought to be included; and

WHEREAS, if the Board of Directors of the Authority (the "Board") approves said application, the Board is to then submit the application to the City Council and, if the City Council also approves the application, it is to amend the ordinance creating the Authority so as to include the additional property as described in the petition; and

WHEREAS, the City Council has, on sixteen previous occasions, amended Ordinance No. 046, 1981, by the adoption of the following ordinances: Ordinance No. 162, 1981; Ordinance No. 002, 1982; Ordinance No. 002, 1993; Ordinance No. 199, 1998; Ordinance No. 148, 2000; Ordinance No. 038, 2004; Ordinance No. 067, 2004; Ordinance No. 099, 2005; Ordinance No. 035, 2008; Ordinance No. 067, 2008; Ordinance No. 080, 2009; Ordinance No. 022, 2010; Ordinance No. 045, 2013; Ordinance No. 049, 2013; Ordinance No. 104, 2013; and Ordinance No. 123, 2013 (collectively, the "Amending Ordinances"); and

WHEREAS, the Board has received a petition for the inclusion of a parcel of property into the boundaries of the Authority from the fee owners thereof;

WHEREAS, the legal description of the property, which is the subject of the petition for inclusion, (the "Property") and the names of fee owners of the Property are set forth on Exhibit "A" attached hereto and incorporated herein by reference; and

WHEREAS, the Board has determined that the addition of the Property and the addition of portions of East Oak Street and Mathews Street right-of-way as depicted on Exhibit "B" attached hereto and incorporated herein by reference (the "Proposed Inclusion Area") into the Authority boundaries would further the objectives and purposes of the Authority as contained in the Plan of Development and has, by Resolution 2017-01, recommended approval of the inclusion of such property by the City Council.

NOW, THEREFORE, BE IT ORDAINED BY THE COUNCIL OF THE CITY OF FORT COLLINS as follows:

Section 1. That the City Council hereby makes and adopts the determinations and findings contained in the recitals set forth above. The Council hereby further finds and determines that the new boundaries of the Authority, as legally described in Section 3 below, constitute the "downtown" of the City of Fort Collins, being a part of the City's "central business district," as these terms are defined in Section 31-25-802, C.R.S.

Section 2. That the City Council hereby approves the inclusion of the Proposed Inclusion Area, including the following described Property, into the boundaries of the Authority and finds that such inclusion is in the best interests of the City and will not substantially modify the Plan of Development:

The East 92.16 Feet of Lot 8, Block 132, City of Fort Collins, County of Larimer, State of Colorado.

Also described in the records of the Assessor of Larimer County, Colorado as a portion of Parcel No. 97123-20-020.

Section 3. That Section 3 of Ordinance No. 046, 1981 (as amended by the Amending Ordinances) be, and hereby is, further amended by deleting the legal description contained therein, which description establishes the boundaries of the Authority, and by substituting the following therefor:

BEGINNING AT THE CENTER OF THE INTERSECTION OF COLLEGE AVENUE AND LAUREL STREET; THENCE WESTERLY ALONG THE CENTERLINE OF LAUREL STREET TO THE CENTERLINE OF SOUTH MASON STREET; THENCE NORTHERLY ALONG THE SAID CENTERLINE OF SOUTH MASON STREET, TO THE WESTERLY EXTENSION OF THE SOUTH LINE OF THE NORTH 60 FEET OF LOT 13, BLOCK 116; THENCE EASTERLY TO THE SOUTHWEST CORNER OF THE NORTH 60 FEET OF SAID LOT 13; THENCE SOUTHERLY ALONG THE EAST RIGHT OF WAY LINE OF MASON STREET, 10 FEET; THENCE EASTERLY PARALLEL WITH LAUREL STREET, 50.0 FEET; THENCE SOUTHERLY PARALLEL WITH MASON STREET, 140.0 FEET TO THE NORTH RIGHT OF WAY LINE OF LAUREL STREET; THENCE EASTERLY ALONG THE SAID RIGHT OF WAY LINE TO THE WEST RIGHT OF WAY LINE OF THE NORTH SOUTH ALLEY IN THE SAID BLOCK 116; THENCE NORTHERLY ALONG THE SAID RIGHT OF WAY LINE TO THE NORTH LINE OF LOT 12 BLOCK 116; THENCE WESTERLY ALONG THE SOUTH RIGHT OF WAY LINE OF AN EAST WEST ALLEY IN BLOCK 116 TO THE EAST RIGHT OF WAY LINE OF SOUTH MASON STREET; THENCE SOUTHERLY ALONG THE SAID EAST LINE 60.00 FEET; THENCE WESTERLY TO THE CENTERLINE OF SOUTH MASON STREET; THENCE NORTHERLY ALONG THE SAID CENTERLINE TO THE WESTERLY EXTENSION OF THE NORTH LINE OF THE SOUTH 37.50 FEET OF LOT 11 BLOCK 116; THENCE EASTERLY TO THE SAID EAST RIGHT OF WAY LINE OF SOUTH MASON STREET; THENCE SOUTHERLY ALONG THE SAID EAST LINE TO THE NORTH RIGHT OF WAY LINE OF THE SAID EAST WEST ALLEY IN BLOCK 116; THENCE EASTERLY ALONG THE SAID NORTH LINE, TO THE SAID WEST RIGHT OF WAY LINE OF THE NORTH SOUTH ALLEY; THENCE NORTHERLY ALONG THE SAID WEST LINE TO THE SOUTH LINE OF THE NORTH 37.50 FEET OF THE SOUTH 50 FEET OF LOT 10 BLOCK 116; THENCE WESTERLY ALONG THE SAID SOUTH LINE AND ITS

WESTERLY EXTENSION TO THE WEST RIGHT OF WAY LINE OF SOUTH MASON STREET; THENCE NORTHERLY ALONG THE SAID WEST LINE TO THE SOUTH LINE OF LOT 5 BLOCK 106 HARRISON'S ADDITION; THENCE WESTERLY ALONG THE SOUTH LINE OF LOT 5 AND ITS EXTENSION TO THE EAST LINE OF THE WEST 60 FEET OF LOT 6 BLOCK 106; THENCE NORTHERLY ALONG THE SAID EAST LINE TO THE SOUTH RIGHT OF WAY LINE OF WEST MYRTLE STREET; THENCE EASTERLY ALONG THE SAID SOUTH LINE TO THE WEST LINE OF THE EAST 65 FEET OF THE SAID LOT 5 BLOCK 106; THENCE SOUTHERLY ALONG THE SAID WEST LINE TO THE SOUTH LINE OF THE NORTH 90 FEET OF THE SAID LOT 5 BLOCK 106; THENCE EASTERLY ALONG THE SAID SOUTH LINE TO THE SAID WEST RIGHT OF WAY LINE OF SOUTH MASON STREET; THENCE NORTHERLY ALONG THE SAID WEST LINE TO THE SAID SOUTH RIGHT OF WAY LINE OF WEST MYRTLE STREET; THENCE EASTERLY ALONG THE SAID SOUTH LINE TO A LINE WHICH IS 58 FEET EAST OF AND PARALLEL WITH THE WEST LINE OF LOT 9 BLOCK 116 HARRISON'S ADDITION; THENCE SOUTHERLY ALONG THE SAID PARALLEL LINE TO THE SOUTH LINE OF THE SAID LOT 9; THENCE EASTERLY ALONG THE NORTH RIGHT OF WAY LINE OF AN EAST WEST ALLEY IN BLOCK 116 TO THE SAID WEST RIGHT OF WAY LINE OF THE NORTH SOUTH ALLEY IN BLOCK 116; THENCE NORTHERLY ALONG THE SAID WEST LINE TO THE SAID SOUTH RIGHT OF WAY LINE OF WEST MYRTLE STREET; THENCE WESTERLY ALONG THE SAID SOUTH LINE TO THE WEST LINE OF THE EAST 74.00 FEET OF LOT 8 BLOCK 116; THENCE NORTHERLY ALONG THE EXTENDED LINE OF THE SAID EAST 74.00 FEET OF LOT 8 TO THE CENTERLINE OF THE SAID WEST MYRTLE STREET; THENCE EASTERLY ALONG THE SAID CENTERLINE TO THE NORTHERLY EXTENSION OF THE CENTERLINE OF THE SAID NORTH SOUTH ALLEY IN BLOCK 116; THENCE ALONG THE NORTHERLY EXTENSION OF THE SAID CENTERLINE OF THE ALLEY IN BLOCK 116 AND ITS NORTHERLY EXTENSION THROUGH BLOCK 115 HARRISON'S ADDITION, TO THE CENTER OF MULBERRY STREET; THENCE WESTERLY ALONG SAID CENTERLINE TO THE EAST RIGHT OF WAY OF MASON STREET; THENCE SOUTHERLY ALONG SAID EAST RIGHT OF WAY TO A POINT ON THE EASTERLY EXTENSION OF THE SOUTH LINE OF THE NORTH HALF OF LOT 1, BLOCK 105, HARRISON'S ADDITION; THENCE WESTERLY ALONG SAID EASTERLY EXTENSION AND ALONG SAID SOUTH LINE TO THE SOUTHWEST CORNER OF THE NORTH HALF OF SAID LOT 1; THENCE NORTHERLY ALONG THE WEST LINE OF SAID LOT 1, AND ITS EXTENSION, AND ALONG THE WEST LINE OF LOT 3, BLOCK 105 HARRISON'S ADDITION AND ITS EXTENSION TO THE CENTER LINE OF MULBERRY STREET; THENCE WESTERLY ALONG SAID CENTERLINE TO THE INTERSECTION OF MULBERRY STREET AND HOWES STREET; THENCE SOUTHERLY ALONG THE CENTERLINE OF HOWES STREET TO THE CENTERLINE OF LAUREL STREET; THENCE WESTERLY ALONG THE CENTERLINE OF LAUREL STREET TO THE SOUTHERLY EXTENSION OF THE CENTERLINE OF THE NORTH SOUTH ALLEY IN BLOCKS 96 AND 95 HARRISON'S ADDITION; THENCE NORTHERLY ALONG THE SAID EXTENSION AND ALONG THE SAID CENTERLINE TO THE EASTERLY EXTENSION OF THE SOUTH LINE OF THE NORTH HALF OF LOT 10 BLOCK 96 HARRISON'S ADDITION; THENCE WESTERLY ALONG THE SAID EXTENDED LINE AND ALONG THE SAID SOUTH LINE TO THE EAST LINE OF MELDRUM STREET; THENCE NORTHERLY ALONG THE SAID EAST LINE, TO THE NORTH LINE OF THE SOUTH HALF OF LOT 9 BLOCK 96 HARRISON'S ADDITION; THENCE EASTERLY ALONG THE SAID NORTH LINE AND ITS EXTENSION TO THE SAID CENTERLINE OF THE NORTH SOUTH ALLEY IN BLOCKS 96 AND 95 HARRISON'S ADDITION; THENCE NORTHERLY ALONG THE SAID CENTERLINE, TO THE EASTERLY EXTENSION OF THE SOUTH LINE OF LOT 6 BLOCK 95 HARRISON'S ADDITION; THENCE WESTERLY ALONG THE SAID EXTENDED LINE AND ALONG THE SAID SOUTH LINE TO THE EAST LINE OF MELDRUM STREET; THENCE NORTHERLY ALONG THE SAID EAST LINE TO THE NORTH LINE OF THE SAID LOT 6 BLOCK 95; THENCE EASTERLY ALONG THE SAID NORTH LINE AND ITS EXTENSION TO THE SAID CENTERLINE OF THE NORTH SOUTH ALLEY; THENCE

NORTHERLY ALONG THE SAID CENTERLINE TO THE CENTERLINE OF MULBERRY STREET; **THENCE** EASTERLY ALONG THE CENTERLINE OF MULBERRY STREET TO THE CENTERLINE OF HOWES STREET; **THENCE** NORTHERLY TO THE INTERSECTION OF HOWES STREET AND MAGNOLIA STREET; **THENCE** WESTERLY ALONG SAID CENTERLINE TO THE INTERSECTION OF MAGNOLIA STREET AND MELDRUM STREET; **THENCE** SOUTHERLY ALONG SAID CENTERLINE TO THE INTERSECTION OF MELDRUM STREET AND MULBERRY STREET; **THENCE** WESTERLY ALONG SAID CENTERLINE TO THE INTERSECTION OF MULBERRY STREET AND WHITCOMB STREET; **THENCE** NORTHERLY ALONG SAID CENTERLINE TO THE INTERSECTION OF WHITCOMB STREET AND MAGNOLIA STREET; **THENCE** EASTERLY ALONG SAID CENTERLINE TO THE INTERSECTION OF MAGNOLIA STREET, SHERWOOD STREET, AND CANYON AVENUE; **THENCE** NORTHEASTERLY ALONG THE CENTERLINE OF CANYON AVENUE TO THE INTERSECTION OF SAID CENTERLINE AND THE LOT LINE BETWEEN LOT 5 AND LOT 6 OF BLOCK 83 EXTENDED; **THENCE** NORTHWESTERLY ALONG SAID LOT LINE 123.1 FEET; **THENCE** NORTHWESTERLY 86 FEET TO A POINT 50 FEET EASTERLY FROM THE NORTHWEST CORNER OF BLOCK 83; **THENCE** NORTHERLY 50 FEET TO THE CENTERLINE OF OLIVE STREET; **THENCE** EASTERLY TO THE INTERSECTION OF THE CENTERLINE OF OLIVE STREET, AND THE EXTENSION OF CENTERLINE OF ALLEY IN BLOCK 82; **THENCE** NORTHERLY ALONG ALLEY CENTERLINES THROUGH BLOCKS 82, 81, TO THE CENTERLINE OF MOUNTAIN AVENUE; **THENCE** WESTERLY ALONG SAID CENTERLINE TO THE INTERSECTION OF SAID CENTERLINE AND CENTERLINE OF SHERWOOD STREET; **THENCE** NORTHERLY ALONG SAID CENTERLINE TO THE INTERSECTION OF A LINE 1-1/2 FEET NORTH OF THE NORTH LINE OF LOT 14, BLOCK 51 AND THE CENTERLINE OF SHERWOOD STREET; **THENCE** EASTERLY ALONG THE SAID LINE 1-1/2 FEET NORTH OF SAID LOT 14 TO THE CENTERLINE OF THE NORTH-SOUTH ALLEY IN BLOCK 51; **THENCE** SOUTHERLY TO THE INTERSECTION OF ALLEY CENTERLINE AND NORTH LOT LINE OF LOT 5, BLOCK 51 EXTENDED; **THENCE** EASTERLY ALONG SAID LOT LINE TO THE CENTERLINE OF MELDRUM STREET; **THENCE** NORTHERLY ALONG SAID CENTERLINE TO THE SOUTHERLY RIGHT-OF-WAY LINE OF THE COLORADO AND SOUTHERN RAILROAD; **THENCE** NORTHWESTERLY, ALONG SAID RIGHT-OF-WAY LINE, TO THE CENTERLINE OF SHERWOOD STREET; **THENCE** NORTHERLY ON SAID CENTERLINE TO THE INTERSECTION OF ELM STREET AND SHERWOOD STREET; **THENCE** EASTERLY ALONG THE NORTH LINE OF BLOCKS 55, 45, AND 35 TO THE NORTHEAST CORNER OF BLOCK 35; **THENCE** NORTHERLY TO THE NORTHWEST CORNER OF BLOCK 26; **THENCE** EASTERLY ALONG THE NORTH LINE OF BLOCK 26, TO THE CENTERLINE OF COLLEGE AVENUE; **THENCE** CONTINUING EASTERLY ALONG THE CENTERLINE OF VINE DRIVE TO A POINT ON THE EAST LINE OF THE WEST 1/2 OF SECTION 12; **THENCE** NORTHERLY TO THE NORTH 1/4 CORNER OF SECTION 12, T7N, R69W OF THE SIXTH P.M.; **THENCE** (CONSIDERING THE SOUTH LINE OF THE SOUTHEAST 1/4 OF SECTION 1 TOWNSHIP 7 NORTH RANGE 69 WEST AS BEARING S89°58'19"E AND WITH THE FOLLOWING BEARINGS CONTAINED HEREIN RELATIVE THERETO) SOUTHERLY ALONG THE EAST LINE OF THE WEST 1/2 OF SAID SECTION 12, S00°07'56"W 46.77 FEET TO A POINT ON THE EXISTING NORTH RIGHT-OF-WAY LINE OF EAST VINE DRIVE; **THENCE** ALONG SAID EXISTING NORTH RIGHT-OF-WAY LINE, N88°18'14"E 602.54 FEET TO THE SOUTHEAST CORNER OF LOT 1, LARIMER COUNTY SHOPS MINOR SUBDIVISION; **THENCE** ALONG THE EASTERLY LINE OF SAID LARIMER COUNTY SHOPS MINOR SUBDIVISION, N01°16'55"W 208.11 FEET, AND AGAIN S85°23'42"W 65.98 FEET, AND AGAIN N55°34'00"W 253.90 FEET, AND AGAIN N18°51'00"E 34.17 FEET, AND AGAIN N73°33'44"E 105.85 FEET, AND AGAIN N12°50'18"E 71.56 FEET, AND AGAIN N10°20'00"W 42.66 FEET, AND AGAIN N41°50'00"W 84.01 FEET, AND AGAIN N51°15'00"W 193.28 FEET, AND AGAIN N67°26'23"W 74.87 FEET; **THENCE** N18°50'30"E 108.60 FEET; **THENCE** N89°59'13"E 1484.20 FEET TO A POINT ON THE WEST LINE OF

ALTA VISTA SUBDIVISION; **THENCE** ALONG SAID WEST LINE, S00°00'00"E 533.86 FEET TO THE SOUTHWEST CORNER OF SAID ALTA VISTA SUBDIVISION; **THENCE** ALONG THE SOUTH LINE OF SAID ALTA VISTA SUBDIVISION, N86°47'41"E 140.22 FEET, AND AGAIN N80°04'26"E 40.61 FEET, AND AGAIN N87°42'34"E 125.10 FEET, AND AGAIN N70°02'35"E 120.45 FEET TO A POINT ON THE EXISTING WESTERLY RIGHT-OF-WAY OF ALTA VISTA STREET AS RECORDED IN THE LARIMER COUNTY RECORDS IN BOOK 2024 AT PAGE 845; **THENCE** ALONG SAID EXISTING WESTERLY RIGHT-OF-WAY LINE, S67°39'55"E 180.15 FEET, AND AGAIN S00°01'55"E 244.97 FEET TO A POINT ON THE EXISTING NORTH RIGHT-OF-WAY LINE OF EAST VINE DRIVE; **THENCE** ALONG SAID EXISTING NORTH RIGHT-OF-WAY LINE, N88°18'14"E 341.16 FEET TO A POINT ON THE EXISTING WEST RIGHT-OF-WAY LINE OF NORTH LEMAY AVENUE; **THENCE** ALONG SAID EXISTING WEST RIGHT-OF-WAY LINE, S00°01'59"E 581.65 FEET TO THE SOUTHEAST CORNER OF TRACT A, EAST VINE STREETS FACILITY P.U.D.; **THENCE** ALONG THE SOUTH LINE OF SAID EAST VINE STREETS FACILITY P.U.D., S88°18'24"W 20.03 FEET TO THE NORTHEAST CORNER OF LOT 2, NEW BELGIUM BREWERY THIRD FILING; **THENCE** ALONG THE EAST LINE OF SAID LOT 2 AND ITS SOUTHERLY EXTENSION, S00°01'59"E 805.42 FEET TO A POINT ON THE EXISTING SOUTH RIGHT-OF-WAY LINE OF BUCKINGHAM STREET; **THENCE** ALONG THE SOUTH RIGHT OF WAY TO THE EAST LINE OF LOT 2 OF THE SECOND REPLAT OF NORTH LEMAY SUBDIVISION SECOND FILING; **THENCE** SOUTHERLY ALONG THE SAID EAST LINE, TO THE SOUTH LINE OF THE SAID LOT 2; **THENCE** WESTERLY ALONG THE SOUTH LINE OF THE SAID LOT 2 TO THE WEST LINE OF THE SAID LOT 2; **THENCE** NORTHERLY ALONG THE SAID WEST LINE TO THE SAID SOUTH RIGHT OF WAY OF BUCKINGHAM STREET; **THENCE** WESTERLY ALONG THE SAID SOUTH RIGHT OF WAY TO THE EAST LINE OF THE PLAT OF VANWORKS SUBDIVISION SECOND FILING; **THENCE** SOUTHERLY ALONG THE SAID EAST LINE TO THE SOUTHERLY LINE OF THAT CERTAIN TRACT OF LAND AS DESCRIBED IN A WARRANTY DEED RECORDED AT RECEPTION NO. 20080043084 LARIMER COUNTY RECORDS; **THENCE** ALONG THE SAID SOUTHERLY LINE, WESTERLY TO THE WEST LINE OF THE SAID VANWORKS SUBDIVISION SECOND FILING; **THENCE** SOUTHERLY ALONG THE SAID WEST LINE AND ITS SOUTHERLY EXTENSION, TO THE NORTHEAST CORNER OF LOT 2, PATRICK SUBDIVISION FIRST FILING; **THENCE** ALONG THE NORTH LINE OF THE SAID LOT 2 AND ITS WESTERLY EXTENSION, TO A POINT ON THE EXISTING EAST RIGHT-OF-WAY LINE OF THIRD STREET; **THENCE** NORTHERLY ALONG SAID EXISTING EAST RIGHT-OF-WAY LINE, TO A POINT ON THE EXISTING SOUTH RIGHT-OF-WAY LINE OF BUCKINGHAM STREET; **THENCE** WESTERLY ALONG THE SAID EXISTING SOUTH RIGHT-OF-WAY LINE TO A POINT ON THE EAST LINE OF THE WEST 1/2 OF SAID SECTION 12; **THENCE** SOUTHERLY ALONG THE EAST LINE OF THE WEST 1/2 OF SAID SECTION 12 TO THE WESTERLY PROLONGATION OF THE NORTH RIGHT OF WAY OF EAST LINCOLN AVENUE; **THENCE** ALONG THE SAID NORTH RIGHT OF WAY OF EAST LINCOLN AVENUE, EASTERLY TO THE SOUTHWEST CORNER OF LOT 2, ODELL BREWING COMPANY SUBDIVISION; **THENCE** NORTHERLY ALONG THE WEST LINE OF SAID LOT 2, TO THE NORTHWEST CORNER OF THE SAID LOT 2; **THENCE** ALONG THE NORTH LINE OF THE SAID LOT 2 AND ALONG THE NORTH LINE OF LOT 1, ODELL BREWING COMPANY SUBDIVISION, EASTERLY TO THE NORTHEAST CORNER OF THE SAID LOT 1; **THENCE** ALONG THE EAST LINE OF THE SAID LOT 1, SOUTHERLY TO THE SOUTHEAST CORNER OF THE SAID LOT 1 AND TO THE SAID NORTH RIGHT OF WAY OF EAST LINCOLN AVENUE; **THENCE** CONTINUING ALONG THE SAID NORTH RIGHT OF WAY OF EAST LINCOLN AVENUE, EASTERLY TO THE WEST LINE OF LOT 2 OF THE REPLAT OF NORTH LEMAY SUBDIVISION SECOND FILING; **THENCE** NORTHERLY ALONG THE SAID WEST LINE TO THE NORTH LINE OF THE SAID LOT 2; **THENCE** EASTERLY ALONG THE NORTH LINE OF LOT 2 AND ALONG THE NORTH LINE OF LOT 3 OF THE REPLAT OF NORTH LEMAY SUBDIVISION TO THE WESTERLY RIGHT OF WAY OF LEMAY AVENUE; **THENCE** SOUTHERLY ALONG THE SAID

WESTERLY RIGHT OF WAY TO THE SAID NORTHERLY RIGHT OF WAY OF EAST LINCOLN AVENUE; **THENCE** EASTERLY ALONG THE SAID NORTH RIGHT OF WAY TO THE NORTHERLY PROLONGATION OF THE EASTERLY RIGHT OF WAY OF SOUTH LEMAY AVENUE; **THENCE** ALONG THE SAID EASTERLY RIGHT OF WAY OF SOUTH LEMAY AVENUE, SOUTHERLY TO THE SOUTHWEST CORNER OF THE BUFFALO RUN APARTMENTS P.U.D.; **THENCE** (CONSIDERING THE WEST LINE OF THE SOUTHWEST QUARTER OF SAID SECTION 7 TOWNSHIP 7 NORTH RANGE 69 WEST, AS BEARING NORTH 00 DEGREES 34 MINUTES 55 SECONDS EAST AND WITH THE FOLLOWING BEARINGS CONTAINED HEREIN RELATIVE THERETO), RUNNING ALONG THE SOUTH LINE OF SAID BUFFALO RUN APARTMENTS P.U.D. THE NEXT FIVE (5) COURSES: 1) NORTH 72 DEGREES 53 MINUTES 48 SECONDS EAST, A DISTANCE OF 93.02 FEET; 2) ALONG THE ARC OF A 465.50 FOOT RADIUS CURVE TO THE RIGHT THROUGH A CENTRAL ANGLE OF 38 DEGREES 32 MINUTES 55 SECONDS, AN ARC DISTANCE OF 313.19 FEET HAVING A CHORD BEARING OF SOUTH 87 DEGREES 49 MINUTES 44 SECONDS EAST, A DISTANCE OF 307.32 FEET; 3) SOUTH 68 DEGREES 33 MINUTES 17 SECONDS EAST, A DISTANCE OF 498.09 FEET; 4) ALONG THE ARC OF A 134.50 FOOT RADIUS CURVE TO THE LEFT THROUGH A CENTRAL ANGLE OF 34 DEGREES, 58 MINUTES 05 SECONDS; AN ARC DISTANCE OF 82.09 FEET, HAVING A CHORD BEARING OF SOUTH 86 DEGREES 02 MINUTES 19 SECONDS EAST, A DISTANCE OF 80.82 FEET; 5) NORTH 80 DEGREES 27. MINUTES 41 SECONDS EAST, ALONG SAID SOUTH LINE AND ITS EASTERLY EXTENSION, A DISTANCE OF 114.77 FEET TO THE WEST LINE OF THAT TRACT OF LAND DESCRIBED AT RECEPTION NO. 89022270; **THENCE** SOUTH 00 DEGREES 38 MINUTES 00 SECONDS WEST ALONG SAID WEST LINE A DISTANCE OF 679.49 FEET; **THENCE** SOUTH 89 DEGREES 23 MINUTES 00 SECONDS WEST A DISTANCE OF 120.53 FEET; **THENCE** SOUTH 00 DEGREES 24 MINUTES 00 SECONDS WEST A DISTANCE OF 921.52 FEET; **THENCE** NORTH 89 DEGREES 38 MINUTES 00 SECONDS WEST A DISTANCE OF 205.59 FEET; **THENCE** SOUTH 00 DEGREES 22 MINUTES 00 SECONDS WEST A DISTANCE OF 136.39 FEET; **THENCE** NORTH 89 DEGREES 38 MINUTES 00 SECONDS WEST A DISTANCE OF 60.00 FEET; **THENCE** SOUTH 00 DEGREES 22 MINUTES 00 SECONDS WEST, A DISTANCE OF 208.73 FEET TO A POINT ON THE NORTH LINE OF COLORADO HIGHWAY 14, AND A POINT ON A NON- TANGENT CURVE TO THE LEFT, **THENCE** RUNNING ALONG SAID NORTH LINE THE NEXT TWO (2) COURSES; 1) ALONG THE ARC OF A CURVE TO THE LEFT THROUGH A CENTRAL ANGLE OF 00 DEGREES 04 MINUTES 18 SECONDS HAVING A RADIUS OF 11,585 FEET, AN ARC DISTANCE OF 14.48 FEET, A CHORD BEARING OF NORTH 89 DEGREES 33 MINUTES 00 SECONDS WEST, A DISTANCE OF 14.48 FEET; 2) NORTH 89 DEGREES 38 MINUTES 00 SECONDS WEST A DISTANCE OF 645.85 FEET TO THE INTERSECTION OF SAID NORTH LINE AND THE EAST RIGHT OF WAY LINE OF SOUTH LEMAY AVENUE; **THENCE** CONTINUING ALONG THE SAID NORTH RIGHT OF WAY OF EAST MULBERRY STREET, WESTERLY TO THE WESTERLY RIGHT OF WAY OF THE SAID SOUTH LEMAY AVENUE; **THENCE** ALONG THE SAID WESTERLY RIGHT OF WAY OF SOUTH LEMAY AVENUE, NORTHERLY TO THE SOUTH RIGHT OF WAY OF THE SAID EAST LINCOLN AVENUE; **THENCE** ALONG THE SAID SOUTH RIGHT OF WAY OF EAST LINCOLN AVENUE TO THE NORTHWEST CORNER OF THAT TRACT OF LAND DESCRIBED AT RECEPTION NO. 94091198; **THENCE** (CONSIDERING THE NORTH LINE OF THE SOUTHEAST QUARTER OF SAID SECTION 12 AS BEARING NORTH 89°29'04" WEST AND WITH ALL BEARINGS CONTAINED HEREIN RELATIVE THERETO) ALONG THE WEST AND SOUTHERLY LINES OF SAID RECEPTION NO. 94091198 THE FOLLOWING 3 COURSES AND DISTANCES: 1) SOUTH 10° 44' 56" WEST, 314.08 FEET; 2) SOUTH 71° 25' 09" EAST, 198.03 FEET; 3) NORTH 87° 59' 46" EAST, 138.53 FEET TO THE WESTERLY RIGHT-OF-WAY LINE OF NORTH LEMAY AVENUE; **THENCE** ALONG SAID WESTERLY RIGHT-OF-WAY LINE THE FOLLOWING 6 COURSES AND DISTANCES: 1) BEGINNING WITH A CURVE CONCAVE TO THE WEST HAVING A CENTRAL ANGLE OF 25° 27' 37", A RADIUS OF 930.93 FEET, AN ARC LENGTH OF 413.68 FEET, AND THE CHORD OF WHICH BEARS SOUTH 10° 56' 48"

EAST, 410.28 FEET; 2) SOUTH 01° 47' 03" WEST, 1519.07 FEET TO A POINT ON THE WEST LINE OF THAT TRACT OF LAND DESCRIBED AT RECEPTION NO. 20050097395; 3) ALONG THE WEST LINE OF SAID TRACT, SOUTH 05° 25' 37" WEST, 59.94 FEET; 4) CONTINUING ALONG THE WEST LINE OF SAID TRACT, SOUTH 02° 03' 31" WEST, 64.95 FEET; 5) CONTINUING ALONG THE WEST LINE OF SAID TRACT, ALONG A CURVE CONCAVE TO THE WEST HAVING A CENTRAL ANGLE OF 17° 18' 36", A RADIUS OF 299.50 FEET, AN ARC LENGTH OF 90.48 FEET, AND THE CHORD OF WHICH BEARS SOUTH 10° 42' 48" WEST, 90.14 FEET; 6) CONTINUING ALONG THE WEST LINE OF SAID TRACT, SOUTH 19° 22' 04" WEST, 13.69 FEET TO THE NORTH LINE OF EAST MULBERRY STREET; **THENCE** ALONG SAID NORTH LINE THE FOLLOWING 2 COURSES AND DISTANCES: 1) NORTH 89° 47' 09" WEST, 205.09 FEET; 2) NORTH 89° 38' 44" WEST, 127.10 FEET TO THE SOUTHEAST CORNER OF LOT 2, SPRINGER THIRD SUBDIVISION; **THENCE** ALONG THE EASTERLY LINE OF SAID LOT 2 THE FOLLOWING 4 COURSES AND DISTANCES: 1) BEGINNING WITH A CURVE CONCAVE TO THE WEST HAVING A CENTRAL ANGLE OF 30° 50' 23", A RADIUS OF 1013.60 FEET, AN ARC LENGTH OF 545.58 FEET, AND THE CHORD OF WHICH BEARS NORTH 19° 18' 37" WEST, 539.01 FEET; 2) ALONG A CURVE CONCAVE TO THE NORTHEAST HAVING A CENTRAL ANGLE OF 04° 42' 22", A RADIUS OF 487.50 FEET, AN ARC LENGTH OF 40.04 FEET, AND THE CHORD OF WHICH BEARS NORTH 32° 23' 02" WEST, 40.03 FEET; 3) ALONG A CURVE CONCAVE TO THE SOUTHWEST HAVING A CENTRAL ANGLE OF 13° 56' 38", A RADIUS OF 512.50 FEET, AN ARC LENGTH OF 124.73 FEET, AND THE CHORD OF WHICH BEARS NORTH 36° 59' 47" WEST, 124.42 FEET; 4) ALONG A CURVE CONCAVE TO THE SOUTHWEST HAVING A CENTRAL ANGLE OF 00° 36' 28", A RADIUS OF 1023.60 FEET, AN ARC LENGTH OF 10.86 FEET, AND THE CHORD OF WHICH BEARS NORTH 44° 16' 20" WEST, 10.86 FEET TO THE NORTH CORNER OF SAID LOT 2; **THENCE** ALONG THE NORTHWESTERLY LINE OF SAID LOT 2, SOUTH 22° 29' 42" WEST, 24.98 FEET TO A POINT ON THE NORTHEASTERLY LINE OF THAT TRACT OF LAND DESCRIBED IN BOOK 883, PAGE 318; **THENCE** ALONG SAID NORTHEASTERLY LINE THE FOLLOWING 2 COURSES AND DISTANCES: 1) BEGINNING WITH A CURVE CONCAVE TO THE SOUTHWEST HAVING A CENTRAL ANGLE OF 14° 52' 11", A RADIUS OF 998.60 FEET, AN ARC LENGTH OF 259.16 FEET, AND THE CHORD OF WHICH BEARS NORTH 51° 43' 42" WEST, 258.43 FEET; 2) NORTH 59° 09' 48" WEST, 276.50 FEET TO THE NORTHWEST CORNER OF SAID TRACT OF LAND DESCRIBED IN BOOK 883, PAGE 318; **THENCE** ALONG THE WEST LINE OF SAID TRACT OF LAND, SOUTH 00° 20' 12" WEST, 239.20 FEET TO A POINT ON THE NORTH LINE OF THE WASTEWATER TREATMENT PLANT NO.1 SUBDIVISION; **THENCE** ALONG SAID NORTH LINE THE FOLLOWING 4 COURSES AND DISTANCES: 1) NORTH 53° 16' 04" WEST, 5.70 FEET; 2) NORTH 79° 09' 04" WEST, 251.50 FEET; 3) NORTH 88° 17' 04" WEST, 452.30 FEET; 4) SOUTH 41° 12' 56" WEST, 89.29 FEET; **THENCE**, NORTH 79° 27' 04" WEST, 590.41 FEET; **THENCE**, NORTH 09° 34' 10" EAST, 985.84 FEET TO THE SOUTHEAST CORNER OF BALDWIN MINOR SUBDIVISION; **THENCE** ALONG THE EAST LINE OF SAID BALDWIN MINOR SUBDIVISION, NORTH 09° 34' 10" EAST, 773.39 FEET TO A POINT ON THE SOUTH RIGHT OF WAY OF EAST LINCOLN AVENUE; **THENCE** ALONG THE SAID SOUTH RIGHT OF WAY OF EAST LINCOLN AVENUE, WESTERLY TO THE EAST LINE OF THE PLAT OF IN-SITU SUBDIVISION AS RECORDED FEBRUARY 6, 2004 AT RECEPTION NO. 20040011665 RECORDS OF THE CLERK AND RECORDER OF LARIMER COUNTY; **THENCE** ALONG THE EAST LINE OF THE SAID IN-SITU SUBDIVISION SOUTHERLY, WESTERLY AND SOUTHERLY TO THE SOUTH LINE OF THE SAID IN-SITU SUBDIVISION; **THENCE** ALONG THE SOUTH LINE OF THE SAID IN-SITU SUBDIVISION TO THE WEST LINE OF THE SAID IN-SITU SUBDIVISION; **THENCE** ALONG THE SAID WEST LINE OF THE IN-SITU SUBDIVISION, NORTHERLY TO THE SAID SOUTH RIGHT OF WAY OF EAST LINCOLN AVENUE; **THENCE** ALONG THE SAID SOUTH RIGHT OF WAY, WESTERLY TO THE SOUTHWESTERLY BANK OF THE CACHE LA POUDDRE RIVER; **THENCE** ALONG THE SAID SOUTHWESTERLY BANK OF THE RIVER, SOUTHEASTERLY TO THE INTERSECTION WITH THE SAID EAST LINE

OF WEST 1/2 OF SECTION 12; **THENCE** ALONG THE SAID EAST LINE OF THE WEST 1/2 OF SECTION 12, SOUTHERLY TO THE NORTHERLY RIGHT-OF-WAY OF RIVERSIDE AVENUE AS ORIGINALLY PLATTED; **THENCE** SOUTHEASTERLY ALONG SAID NORTHERLY RIGHT OF WAY, TO THE SOUTHERLY RIGHT-OF-WAY OF MULBERRY STREET; **THENCE** WESTERLY ALONG SAID SOUTHERLY RIGHT-OF-WAY TO THE WESTERLY RIGHT-OF-WAY OF RIVERSIDE AVENUE; **THENCE** NORTHWESTERLY ALONG SAID WESTERLY RIGHT-OF-WAY TO THE SOUTHERLY RIGHT-OF-WAY OF MOUNTAIN AVENUE; **THENCE** WESTERLY ALONG SAID SOUTHERLY RIGHT-OF-WAY TO THE PROPERTY LINE BETWEEN LOTS 3 AND 4 OF BLOCK 141; **THENCE** SOUTHERLY ALONG SAID LOT LINE TO THE CENTER OF THE ALLEY IN BLOCK 141; **THENCE** WESTERLY ALONG CENTER OF SAID ALLEY TO A POINT 20 FEET WEST OF THE NORTHEAST CORNER OF LOT 17, BLOCK 141; **THENCE** SOUTHERLY ALONG A LINE PARALLEL TO AND 20 FEET WESTERLY FROM THE EAST LINE OF SAID LOT 17, AND ITS SOUTHERLY EXTENSION, TO THE SOUTH RIGHT OF WAY OF EAST OAK STREET; **THENCE** EASTERLY ALONG THE SAID SOUTH RIGHT OF WAY TO THE WEST RIGHT OF WAY OF PETERSON STREET; **THENCE** SOUTHERLY ALONG THE SAID WEST RIGHT OF WAY TO THE NORTH RIGHT OF WAY OF EAST OLIVE STREET; **THENCE** WESTERLY ALONG THE SAID NORTH RIGHT OF WAY TO THE CENTERLINE OF MATHEWS STREET; **THENCE** NORTHERLY ALONG THE SAID CENTERLINE OF MATHEWS STREET TO THE POINT OF INTERSECTION WITH THE EASTERLY EXTENSION OF THE SOUTH LINE OF THE NORTH 10 FEET OF LOT 2, BLOCK 132; **THENCE** WESTERLY ALONG SAID EASTERLY EXTENSION TO THE SOUTHEAST CORNER OF THE NORTH 10 FEET OF SAID LOT 2 AND THE WEST RIGHT-OF-WAY LINE OF MATHEWS STREET; **THENCE** NORTHERLY ALONG SAID WEST RIGHT-OF-WAY LINE, TO THE SOUTHEAST CORNER OF LOT 8, BLOCK 132; **THENCE** WESTERLY ALONG THE SOUTH LINE OF SAID LOT 8 TO THE SOUTHWEST CORNER OF THE EAST 92.16 FEET OF LOT 8; **THENCE** NORTHERLY ALONG THE WEST LINE OF THE EAST 92.16 FEET OF SAID LOT 8 TO A POINT ON THE SOUTH RIGHT-OF-WAY LINE OF EAST OAK STREET; **THENCE** WESTERLY ALONG SAID SOUTH RIGHT-OF-WAY LINE TO THE POINT OF INTERSECTION WITH THE CENTERLINE OF AN ALLEY IN BLOCK 132; **THENCE** SOUTHERLY ALONG THE CENTERLINE OF SAID ALLEY TO THE WESTERLY EXTENSION OF THE NORTH LINE OF TRACT TWO OAKPARK PUD; **THENCE** EASTERLY ALONG THE SAID EXTENDED LINE AND ALONG THE NORTH LINE OF THE SAID TRACT TWO TO THE WEST RIGHT OF WAY OF MATHEWS STREET; **THENCE** SOUTHERLY ALONG THE SAID WEST RIGHT OF WAY TO THE SOUTH LINE OF THE SAID TRACT TWO OAKPARK PUD; **THENCE** WESTERLY ALONG THE SAID SOUTH LINE AND ITS EXTENSION TO THE SAID CENTERLINE OF THE NORTH SOUTH ALLEY IN BLOCK 132; **THENCE** SOUTHERLY ALONG SAID ALLEY TO A POINT 10 FEET SOUTH OF THE NORTHWEST CORNER OF LOT 2; **THENCE** EASTERLY AND PARALLEL TO THE NORTH LINE OF LOT 2 TO THE CENTERLINE OF MATHEWS STREET; **THENCE** SOUTHERLY ALONG THE CENTERLINE OF MATHEWS STREET TO THE CENTERLINE OF OLIVE STREET; **THENCE** EAST ALONG THE CENTERLINE TO A POINT OPPOSITE THE EAST LINE OF LOT 8, BLOCK 143; **THENCE** SOUTH TO THE CENTERLINE OF THE EAST WEST ALLEY IN BLOCK 143; **THENCE** WEST TO THE CENTERLINE OF MATHEWS STREET; **THENCE** SOUTH TO A POINT OPPOSITE THE SOUTH LINE OF LOT 4, BLOCK 133; **THENCE** WESTERLY ALONG THE SOUTH LINE OF LOT 4 TO THE CENTERLINE OF THE NORTH-SOUTH ALLEY IN BLOCK 133; **THENCE** NORTHERLY ALONG SAID ALLEY TO THE CENTERLINE OF EAST OLIVE STREET; **THENCE** WESTERLY TO THE INTERSECTION OF EAST OLIVE STREET AND REMINGTON STREET; **THENCE** SOUTHERLY ALONG SAID CENTERLINE TO A POINT OPPOSITE THE NORTH LINE OF LOT 15, BLOCK 133; **THENCE** EASTERLY ALONG THE NORTH LINE OF LOT 15 TO THE CENTERLINE OF THE NORTH-SOUTH ALLEY IN BLOCK 133; **THENCE** SOUTHERLY ALONG SAID ALLEY TO THE CENTERLINE OF EAST MAGNOLIA STREET; **THENCE** WESTERLY TO THE INTERSECTION OF EAST MAGNOLIA STREET AND REMINGTON STREET; **THENCE** SOUTHERLY ALONG SAID CENTERLINE TO



THE INTERSECTION OF REMINGTON STREET AND MULBERRY STREET; THENCE WESTERLY ALONG THE CENTERLINE OF MULBERRY STREET TO THE INTERSECTION OF THE EXTENSION OF THE CENTERLINE OF THE ALLEY IN BLOCK 125; THENCE SOUTHERLY ON THE CENTERLINE OF ALLEYS THROUGH BLOCKS 125 AND 126 TO THE CENTERLINE OF LAUREL STREET; THENCE WESTERLY ON SAID CENTERLINE TO THE POINT OF BEGINNING.

Section 4. That the Plan of Development is hereby amended by the City Council so as to delete the legal description of the boundaries of the Authority, and to substitute therefor the legal description contained in Section 3 of this Ordinance.

Introduced, considered favorably on first reading, and ordered published this 21st day of February, A.D. 2017, and to be presented for final passage on the 7th day of March, A.D. 2017.

ATTEST:


W Winkelman
City Clerk


Mayor


Passed and adopted on final reading on the 7th day of March, A.D. 2017.

ATTEST:

W Winkelman
City Clerk



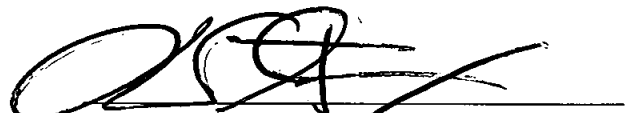

Mayor

Exhibit "A"

Legal Description and Fee Owners of Property
To be included in District

Legal Description:

The East 92.16 Feet of Lot 8, Block 132, City of Fort Collins, County of Larimer, State of Colorado.


Also described in the records of the Assessor of Larimer County, Colorado as a portion of Parcel No. 97123-20-020.

Fee Owners: Robert Davis and Laurie Davis

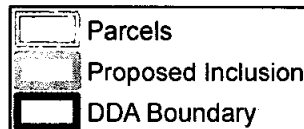
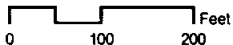
Downtown Development Authority

Proposed Inclusion Area

EXHIBIT B



Scale 1:2,400



City of
Fort Collins
GIS

Amended: September 17, 2013
Printed: February 02, 2017